

Administrative Plat Application Form

This form shall be submitted with each application for an administrative plat.

Applicant		Property Owner (if different)
 Name		Name
Street Address		Street Address
City, State Zip		City, State Zip
Phone		Phone
Fax		Fax
E-mail		E-mail
Architect (if different)		Engineer/Land Surveyor (if different)
Name		Name
Street Address		Street Address
City, State Zip		City, State Zip
Phone		Phone
Fax		Fax
E-mail		E-mail
Project Name:	Subdivision:	Reviewer:

Legal Description				
	(Subdivision)	(Lot)	(Block)	
Current Zoning				
Present Use of Prope				
Proposed Use of the	Property			
Total Area of Site				
Draiact Nama	Subdivis	ion:	Reviewer:	

. Description of pro	pposed property change, inc	 cluding lot numbers,	name, etc.	
				

Required Information

	 Three (3) copies of the minor plat; minimum 11 Texas registered surveyor 	in. x 17 in. size Mylar originals sealed by a state of
		n 11 in. x 17 in. size
	□ All fees	
	\square One (1) Adobe Acrobat PDF of each page presen	ted to the City for review
	□ Vicinity map	
	□ North arrow	
	☐ Revision date	
	☐ Legal description	
	□ Scale	
	\square Tabulations that include:	
	$\ \square$ The area and lot width of each lot involved i	n the combination before the proposed subdivision
	$\ \square$ The area and lot width of each lot involved in	n the combination after the proposed subdivision
	☐ Use and ownership of abutting parcels or lots	
	\square Location and dimensions (including all curve dat	a, the lengths of all arcs, radii, internal angles, points
	of curvature, lengths and bearings of tangents) of	of abutting right-of-way, lots, open space, and
	buffers	
	☐ Proposed generalized use of lots (e.g., mixed-use	e, single-family attached, multi-family, industrial,
	commercial or office, or institutional), provided	on a separate attached description
	 Proposed location and width of utility easement 	s, if changed
	, , ,	·
	•	
	location width of all recorded streets and ways	ntersecting the boundaries of the tract being
	divided	
	☐ All required notes, certifications, and signatures	
Ι, _	I, (print or type	name), certify with my signature below that the
		lete, true, and correct, to the best of my knowledge.
C: -	Circohomo of Applicant	Data
Sig	Signature of Applicant	Date
Pro	Project Name: Subdivision:	Reviewer:



Certificate of Occupancy Application Form

This form shall be submitted with each application for a certificate of occupancy.

Applicant		Property Owner (if different)
Name		Name
Street Address		Street Address
City, State Zip		City, State Zip
Phone		Phone
Fax		Fax
E-mail		E-mail
Architect (if different)		Engineer/Land Surveyor (if different)
Name		Name
Street Address		Street Address
City, State Zip		City, State Zip
Phone		Phone
Fax		Fax
E-mail		E-mail
Project Name:	Lot #:	Reviewer:

PROPERTY PROFILE Legal Description _____ (Subdivision) (Lot) (Block) Current Zoning _____ Present Use of Property Proposed Use of the Property Total Area of Site _____ Square Footage of the Space you will be Occupying _____ Will there be any structural, electrical, plumbing, or HVAC changes to accommodate the new occupancy? If yes, explain: I, _____ (print or type name), certify with my signature below that the information included in my submittal packet is complete, true, and correct, to the best of my knowledge. Signature of Applicant Date Project Name: _____ Lot #: _____ Reviewer: _____




Subdivision Name Change Application Form

This form shall be submitted with each application for a subdivision name change.

Applicant		Property Owner (if different)
Name		Name
Street Address		Street Address
City, State Zip		City, State Zip
Phone		Phone
Fax		Fax
E-mail		E-mail
Architect (if different)		Engineer/Land Surveyor (if different)
Name		Name
Street Address		Street Address
City, State Zip		City, State Zip
Phone		Phone
Fax		Fax
E-mail		E-mail
Project Name:	Subdivision:	Reviewer:

Legal Description				
	(Subdivision)	(Lot)	(Block)	
Current Zoning				
Present Use of Prope				
Proposed Use of the	Property			
Total Area of Site				
Draiact Nama	Subdivis	ion:	Reviewer:	

Required Information			
revised name and following a "This is an existing appro Planning and Zoning Con A name and signature line Name and signature line	ts in the subdivision hich shall be the same as the additional text appearing on ved subdivision that is filing hmission on (date) e for the Mayor	for a name change only. Approved by proval by the Public Works Coordinato	the
I,information included in my subm	(print or type name), iittal packet is complete, tru	certify with my signature below the	at the ledge.
Signature of Applicant		Date	
Project Name:	Subdivision:	Reviewer:	





Conditional Use Permit Application Form

This form shall be submitted with each application for a conditional use permit.

Applicant		Property Owner (if different)
 Name		Name
Street Address		Street Address
City, State Zip		City, State Zip
Phone		Phone
Fax		Fax
E-mail		E-mail
Architect (if different)		Engineer/Land Surveyor (if different)
Name		Name
Street Address		Street Address
City, State Zip		City, State Zip
Phone		Phone
Fax		Fax
E-mail		E-mail
Project Name:	Lot#:	Reviewer:

Legal Description				
·	(Subdivision)	(Lot)	(Block)	
Current Zoning				
Present Use of Prop	erty			
Proposed Use of the	Property (for conditio	nal use)		
Total Area of Site				
Project Name:	Lot#:		Reviewer:	

	any, along with a brief description of why the subject property is a better location that each of the other vacant parcels:
2.	A list of similar existing uses in the vicinity of the parcel proposed for development:
3.	If the use is required to be separated from the same use, or from a different use, a brief description of the nearest such use with an indication of the linear distance to it:
1.	A description of any proposed mitigation strategies that will be employed to lessen the potential negative impact to surrounding land uses and public streets:
5.	A description of any proposed limitation on operations:
ò.	A narrative regarding how the proposed use complies with the standards of Section 2-2-1.05, Conditional Uses:
7.	Any other supporting documentation required for the use by Section 2-2-1.05, Conditional Uses:
.	oject Name: Lot#: Reviewer:

Map Sheet General Require	ements		
□ Largest engineering sca□ Key map with scale□ North arrow□ Title block with name o			
Information Requirements			
 □ Existing or future uses of □ Lot area of the parcel p □ Proposed floor area of f □ Location of all freestand □ Dimensions and height □ Door access to each ind □ Location, type, and screet □ Location of all parking at Location of all access do 	ct property as well as surple all abutting properties roposed for development the conditional use ding and wall signage of all freestanding and valividual use – internal arreas and circulation aislatives reas with an indication all structures arry)	vall signage d external osed outdoor storage	r an additional
		name), certify with my signature b plete, true, and correct, to the best of i	
Signature of Applicant		Date	
Project Name:	Lot#:	Reviewer:	



Drainage Plan Application Form


This form shall be submitted with each application for a site plan.

Applicant		Property Owner (if different)
Name		Name
Street Address		Street Address
City, State Zip		City, State Zip
Phone		Phone
Fax		Fax
E-mail		E-mail
Engineer		
Name		-
Street Address		
City, State Zip		
Phone		
Fax		
E-mail		
Project Name:	Lot#:	Reviewer:

Site Address				
Legal Description				
	(Subdivision)	(Lot)	(Block)	
Current Zoning				
Present Use of Prop				
Proposed Use of the	e Property			
Total Area of Site				
Total Alea of Site				

Required Information

				nd the contact information for the engi	neering
		that prepared the drain	• •		
		mmary sheet that show	S:		
		Project location			
		Existing/proposed condition	ions		
		ocation with respect to a	areas of special flood h	nazard	
		Existing and proposed rur	noff estimations		
		Storm drainage detentior	n estimations		
		Soil data information			
		Direction of flow			
	A dra	ainage area map that sho	ws:		
		Delineation of all contribu			
		Contours	0		
		Spot elevations			
		Direction of flow			
		Right-of-way/property lin	as and dimensions		
		Existing and proposed sto		uding outfall	
		culations, sheet that sho		dulig Odtiali	
Ш		Time concentration estim			
		Runoff coefficient assump			
		Storage volume calculation			
		of recorded plat or mos of concept plan (if site is	• • • • • • • • • • • • • • • • • • • •		
info		ion included in my su		me), certify with my signature below mplete, true, and correct, to the bes	
 Sig	nature	e of Applicant		 Date	
Pro	ject N	lame:	Lot#:	Reviewer:	





Final Plat Application Form

This form shall be submitted with each application for a final plat.

Applicant		Property Owner (if different)
 Name		Name
Street Address		Street Address
City, State Zip		City, State Zip
Phone		Phone
Fax		Fax
E-mail		E-mail
Architect (if different)		Engineer/Land Surveyor (if different)
 Name		Name
Street Address		Street Address
City, State Zip		City, State Zip
Phone		Phone
Fax		Fax
E-mail		E-mail
Project Name:	Subdivision:	Reviewer:

Legal Description				
	(Subdivision)	(Lot)	(Block)	
Current Zoning				
Present Use of Prope				
Proposed Use of the	Property			
Total Area of Site				
Project Name:	Subdivisi	ion:	Reviewer:	

1.	bloo	escription of existing property. If the property has bock(s), and subdivision name. If the property has be scription:	
2.	 Des	escription of proposed property change, including l	ot numbers, name, etc.
Re	quire	red Information	
		ree (3) copies of the final plat; minimum 20 in. x 24 xas registered surveyor	in. size Mylar originals sealed by a state of
	Twe	velve (12) copies in black or blue line copies of the	original Mylar final plat
	Twe	velve (12) copies of a "letter of explanation" explain	ning the details of the final plat
	One	ne (1) copy in blue or black line of all originals in 11	in. x 17 in. size
	All f	fees	
	One	ne (1) Adobe Acrobat PDF of each page presented t	o the City for review
	Ow	vner affidavit of no conveyance of any interest and	that no additional liens exist on the land within
	the	e plat since the date of the original title opinion (tit	le search)
	Tax	x certificates; City, County, and School	
	Fina	nal plans and specifications for all required improve	ements
	Vici	cinity map	
	Nor	orth arrow	
	Rev	vision date	
	Leg	gal description	
	Scal	ale	
	Con	ntour lines (at one-foot intervals)	
	Tab	bulations that include:	
		The number of lots in the subdivision	
		The size of the parcel	
		The number of dwelling units proposed (provided	d on a separated attached description)
		The number of square feet of nonresidential floo	r area proposed, by generalized use (provided
		on a separate attached description)	
		Water available for fire protection	
	Use	e and ownership of abutting parcels or lots	
	Loca	cation and dimensions (including all curve data, the	e lengths of all arcs, radii, internal angles, points
	of c	curvature, lengths and bearings of tangents) of:	
		Right-of-way, streets, alleys, railroads, lots, open buffers	space, parks, protected natural resources, and
		Utility and access easements	
		Private access easements	
Pro	oiect	t Name: Subdivision:	Reviewer:

Pro	Project Name: Subdivision: Re	eviewer:
Sig	Signature of Applicant	Date
inf	I, (print or type name), certify wit information included in my submittal packet is complete, true, and corr	ect, to the best of my knowledge.
	(print or type name) certify with	h my signature helow that the
	☐ All required notes, certifications, and signatures	
	☐ Traffic study (if necessary)	ns for the other phases
	improvements shall be provided on a separate attached description	r
	☐ If the proposed subdivision is to be constructed in several phases, a subdivision improvements will be phased. Anticipated time lines for	
		-
	 Proposed location, size, and linear footage of sanitary sewer lines a individual treatment systems provided on utility and street construct 	_
		ided on a separate utility sheet
	☐ Proposed location, size, and linear footage of proposed potable was utility sheet	er lines, provided on a separate
	☐ Proposed generalized use of lots (<i>e.g.</i> , mixed-use, single-family atta commercial or office, or institutional), provided on a separate attac	-
	must be provided on a separate attached description Dranged generalized use of lets (a.g., mixed use single family attached)	chad multi family industrial
	the subdivision, along with statements for responsibility for mainte	, , ,
	schools) or other special uses of land to be considered for dedicatio property that may be granted by deed and covenants for the comm	•
_	playgrounds, protected resources and open spaces, sites for places	
	property based on mean sea level datum and shown on the plat Delineation and area of special use areas, including the location and	I size of proposed parks
	no established bench mark exists, show permanent bench marks th	
	in new subdivision, numbered consecutively☐ The accurate location, material, type and description of all permane	ent control monuments. Where
	$\ \square$ All block indications, if any; lot numbers; all individual areas designated	ated by number or letter, and lots
	monuments, which shall be accurately described on the plat Proposed names of streets	
	$\ \square$ Distances and angles, or true bearings if available, to the estable	ished street lines or official
	intersecting the boundaries of the parcel being platted	Trecorded Streets and ways
	 The outer boundary lines of the parcel proposed for subdivision and true bearings if available, and the exact location width of al 	·




Floodplain Development Plan Application Form

This form shall be submitted with each application for a site plan.

Applicant		Property Owner (if different)
Name		Name
Street Address		Street Address
City, State Zip		City, State Zip
Phone		Phone
Fax		Fax
E-mail		E-mail
Engineer/Land Surveyor		
Name		
Street Address		
City, State Zip		
Phone		
Fax		
E-mail		
Project Name:	Lot#:	Reviewer:

Site Address				
(Sub	odivision)	(Lot)	(Block)	
Current Zoning				
Present Use of Property				
Proposed Use of the Proper	ty			
Total Area of Site				

•	red Information				
er A lin Pr	ngineering/surveying site plan that identific	od zones with a seal from (PE)	e elevation structures (with finish	ermation for the ed floor elevations), property sional Land Surveyor (RPLS) or	
_	pian ter any graan	is that is to occur.			
,		(print or type	name), certify with	my signature below that th	e
	nation included in r ledge.	ny submittal packet is	complete, true, and	correct, to the best of m	У
			_		_
ignat	ture of Applicant		D	ate	






Land Clearing Permit Application Form

This form shall be submitted with each application for a land clearing permit.

Applicant		Property Owner (if different)
 Name		Name
Street Address		Street Address
City, State Zip		City, State Zip
Phone		Phone
Fax		Fax
E-mail		E-mail
Architect (if different)		Engineer/Land Surveyor (if different)
Name		Name
Street Address		Street Address
City, State Zip		City, State Zip
Phone		Phone
Fax		Fax
E-mail		E-mail
Project Name:	Lot #:	Reviewer:

Legal Description			(2)	
	(Subdivision)	(Lot)	(Block)	
Current Zoning		<u>-</u>		
Present Use of Prope	-			
Proposed Use of the	Property			
Total Area of Site				

Narrative			
☐ Work description			
Map Sheet General Requirer	nents		
 24 in. x 36 in. sheet size Largest engineering scale Key map North arrow Title block with name of an arrow 	e possible applicant and date of subm	nittal	
Required Information			
 One (1) complete applica All fees Official tree survey prepa Demarcation of property Dimensions of the prope Access points to public re 	red by a licensed state arbo lines with dimensions rty to be cleared	orist, landscape architect, or la	indscape contractor
information included in my s	(print or type hai ubmittal packet is complet	me), certify with my signatu e, true, and correct, to the bes	ire below that the st of my knowledge.
Signature of Applicant		Date	
5			
Project Name:	Lot #:	Reviewer:	





Major Modification of Plat Application Form

This form shall be submitted with each application for a major modification to a plat.

Applicant		Property Owner (if different)
 Name		Name
Street Address		Street Address
City, State Zip		City, State Zip
Phone		Phone
Fax		Fax
E-mail		E-mail
Architect (if different)		Engineer/Land Surveyor (if different)
Name		Name
Street Address		Street Address
City, State Zip		City, State Zip
Phone		Phone
Fax		Fax
E-mail		E-mail
Project Name:	Subdivision:	Reviewer:

Legal Description				
	(Subdivision)	(Lot)	(Block)	
Current Zoning				
Present Use of Prope				
Proposed Use of the	Property			
Total Area of Site				
Draiact Nama	Subdivis	ion:	Reviewer:	

1.	block(s been previously subdivided, provided the lot(s), s been subdivided, provide the metes and bounds
2.	Descri	iption of proposed property change, includir	g lot numbers, name, etc.
Re	quired	Information	
		(3) copies of the final plat; minimum 20 in. registered surveyor	24 in. size Mylar originals sealed by a state of
	Twelv	e (12) copies in black or blue line copies of t	ne original Mylar final plat
	Twelv	e (12) copies of a "letter of explanation" exp	laining the details of the final plat
	One (1) copy in blue or black line of all originals in	11 in. x 17 in. size
	All fee	25	
	One (1) Adobe Acrobat PDF of each page presente	d to the City for review
	Owne	r affidavit of no conveyance of any interest a	and that no additional liens exist on the land within
	the pl	at since the date of the original title opinion	(title search)
	Tax ce	ertificates; City, County, and School	
	Final p	plans and specifications for all required impr	ovements
	Vicinit	ty map	
	North	arrow	
	Revisi	on date	
	Legal	description	
	Scale		
	Conto	our lines (at one-foot intervals)	
	Tabula	ations that include:	
	□ Tł	ne number of lots in the subdivision	
	☐ Th	ne size of the parcel	
		ne number of dwelling units proposed (provi	ded on a separated attached description)
		ne number of square feet of nonresidential f	oor area proposed, by generalized use (provided
	or	n a separate attached description)	
	\square W	ater available for fire protection	
		nd ownership of abutting parcels or lots	
			the lengths of all arcs, radii, internal angles, points
		vature, lengths and bearings of tangents) of	
		ght-of-way, streets, alleys, railroads, lots, op uffers	en space, parks, protected natural resources, and
	□ U	tility and access easements	
	□ Pr	rivate access easements	
Pro	oiect Na	ame: Subdivision:	Reviewer:

Pro	oject Name: Subdivision: Reviewer:
Sig	gnature of Applicant Date
I, _ inf	(print or type name), certify with my signature below that the formation included in my submittal packet is complete, true, and correct, to the best of my knowledge.
	(which on those wares) countify with you signed was halow that the
	All required City certifications and signatures
	All required Master Notes
	If the proposed subdivision is one of several phases, conceptual plans for the other phases Traffic study (if necessary)
	improvements shall be provided on a separate attached description
	subdivision improvements will be phased. Anticipated time lines for construction of the
	Proposed location of fire hydrants, provided on utility and street construction plans If the proposed subdivision is to be constructed in several phases, a staging plan that shows how the
	individual treatment systems provided on utility and street construction plans
	Proposed location, size, and linear footage of sanitary sewer lines and sewerage facilities, except
	utility sheet Proposed location, size, and linear footage of natural gas lines, provided on a separate utility sheet
	Proposed location, size, and linear footage of proposed potable water lines, provided on a separate
	commercial or office, or institutional), provided on a separate attached description
	Proposed generalized use of lots (e.g., mixed-use, single-family attached, multi-family, industrial,
	must be provided on a separate attached description
	property that may be granted by deed and covenants for the common use of the property owners in the subdivision, along with statements for responsibility for maintenance. Actual use descriptions
	schools) or other special uses of land to be considered for dedication to public use, and of all
	playgrounds, protected resources and open spaces, sites for places of public assembly (including
	Delineation and area of special use areas, including the location and size of proposed parks,
	no established bench mark exists, show permanent bench marks that have been established on the property based on mean sea level datum and shown on the plat
	The accurate location, material, type and description of all permanent control monuments. Where
	in new subdivision, numbered consecutively
	All block indications, if any; lot numbers; all individual areas designated by number or letter, and lots
	Linear footage of proposed new right-of-way
	Proposed names of streets
	☐ Distances and angles, or true bearings if available, to the established street lines or official monuments, which shall be accurately described on the plat
	intersecting the boundaries of the parcel being platted
	and true bearings if available, and the exact location width of all recorded streets and ways
	☐ The outer boundary lines of the parcel proposed for subdivision, with accurate distances, angles,



Preliminary Plat Application Form

This form shall be submitted with each application for a preliminary plat.

Applicant		Property Owner (if different)
Name		Name
Street Address		Street Address
City, State Zip		City, State Zip
Phone		Phone
Fax		Fax
E-mail		E-mail
Architect (if different)		Engineer/Land Surveyor (if different)
Name		Name
Street Address		Street Address
City, State Zip		City, State Zip
Phone		Phone
Fax		Fax
E-mail		E-mail
Project Name:	Subdivision:	Reviewer:

Legal Description				
	(Subdivision)	(Lot)	(Block)	
Current Zoning				
Present Use of Prope				
Proposed Use of the	Property			
Total Area of Site				
Project Name:	Subdivisi	ion:	Reviewer:	

1.	, -	Description of existing property. If the property has been previously subdivided, provided the lot(s), block(s), and subdivision name. If the property has been subdivided, provide the metes and bounds description:				
						
2.	Description of propose	d property change, including	lot numbers, name, etc.			
Re	equired Information					
	Three (3) copies of the All fees	preliminary plat; minimum 20) in. x 24 in. size in blue or black line			
	One (1) Adobe Acrobat	t PDF of each page presented	to the City for review			
	Title opinion (title sear	ch) from a title guaranty com	oany not more than 30 days old			
	Three (3) original copie	es of a letter of transmittal				
	Vicinity map					
	North arrow					
	Revision date					
	Legal description of the	e parcel proposed for subdivis	ion			
	Scale					
	Contour lines (at one-f	oot intervals)				
	Tabulations that includ	e:				
	☐ The number of lots	in the subdivision				
	\Box The size of the pare	cel				
	☐ Water available for	r fire protection				
	Use and ownership of	abutting parcels or lots				
	Location and dimensio	ns of right-of-ways, lots, utilit	y easements, open spaces, and buffers			
	Required justifications	for cul-de-sacs, if cul-de-sacs	are proposed			
			eliminary plans for the furnishings of water,			
	•	•	wers and general drainage facilities			
			ngle-family attached, multi-family, industrial,			
		• •	separate attached description			
	· ·		vic (including church) or school sites or other			
		be considered for dedication	to public use, provided on a separate attached			
	description					
	• •		everal phases, a staging plan that shows how the			
	•	·	ed time lines for construction of the			
	•	provided on a separate attac	•			
	·	•	ge disposal/outfall, including location of			
		bridge, provided on a separat				
		· ·	conceptual plans for the other phases			
	Traffic study (if necessa	лу)				
Pro	oiect Name:	Subdivision:	Reviewer:			

t,(print	or type name), certify with my signature be t is complete, true, and correct, to the best of n	low that the
information included in my submittal packe	t is complete, true, and correct, to the best of n	ıy knowledge.
Signature of Applicant	Date	

Project Name: _____ Subdivision: _____ Reviewer: _____



Rezoning Application Form

This form shall be submitted with each application for a rezoning.

Applicant		Property Owner (if different)
Name		- Name
Street Address		Street Address
City, State Zip		City, State Zip
Phone		Phone
Fax		Fax
E-mail		E-mail
Architect (if different)		Engineer/Land Surveyor (if different)
Name		Name
Street Address		Street Address
City, State Zip		City, State Zip
Phone		Phone
Fax		Fax
E-mail		E-mail
Project Name:	Lot#:	Reviewer:

PROPERTY PROFILE Legal Description _____ (Lot) (Subdivision) (Block) Current Zoning _____ Proposed Zoning _____ Present Use of Property Proposed Use of the Property Total Area of Site _____ The rezoning is requested due to the following reason(s) Fees ☐ YES ☐ NO I, _____ (print or type name), certify with my signature below that the information included in my submittal packet is complete, true, and correct, to the best of my knowledge. Signature of Applicant Date

Project Name: _____ Lot#: _____ Reviewer: _____



Right-of-Way Encroachment Application Form

This form shall be submitted with each application for a right-of-way encroachment.

Applicant		Property Owner (if different)
 Name		
Street Address		Street Address
City, State Zip		City, State Zip
Phone		Phone
Fax		Fax
E-mail		E-mail
Architect (if different)		Engineer/Land Surveyor (if different)
Name		Name
Street Address		Street Address
City, State Zip		City, State Zip
Phone		Phone
Fax		Fax
E-mail		E-mail
Project Name:	Lot#:	Reviewer:

Site Address		 	
Legal Description	(6.14)	(01-1)	
Current Zoning	(Subdivision)	(Block)	
2011 2011111g			
Proposed Use of the	Property		
Total Area of Site			
Total Area of Buildin	g		
Encroachment into F	Right-of-Way		
		, certify with my signa	
Signature of Applica	nt	 Date	
	L 0+#+	Reviewer:	



Sign Permit Application Form

This form shall be submitted with each application for a sign permit.

Applicant		Property Owner (if different)	_
Name		Name	_
Street Address		Street Address	_
City, State Zip		City, State Zip	_
Phone		Phone	_
Fax		- Fax	_
E-mail		E-mail	_
Architect (if different)		Sign Contractor (if different)	
Name		Name	_
Street Address		Street Address	_
City, State Zip		City, State Zip	_
Phone		Phone	_
Fax		Fax	_
E-mail		E-mail	_
Project Name:	Permit#:	Reviewer:	_

Site Address				
Legal Description				
(Su	ıbdivision)	(Lot)	(Block)	
Current Zoning				
Present Use of Property				
Proposed Use of the Prope				
Total Area of Site				
	Permit#:			

Pla	n Sheet General Require	ments		
	Largest engineering scal Key map North arrow	e possible		
	Title block with name of Demarcation of propert	applicant and date of sub y lines with dimensions	omittal	
Re	quired Information			
Re-	One (1) complete application All fees Photos of the part of the from the street Existing or proposed/application of all existing a of-way, and all sight distribution of the coation of nearest pave Location of all existing at Location of the nearest: Dimensions and height or part of the nearest: Parcel that contains Historical site, lander Point of entrance in Design elevations, or a complete site of the contains of each of the contains of the nearest and colors. Materials and colors of the proposed illumination and proposed illumination and proposed illumination.	proved buildings nd proposed/approved st cance triangles ement edge of a public str cting and proposed trees v asements nd proposed attached sig es, and/or awnings that wi of all existing, approved, a cor could contain a public mark, or district to any area zoned or used design theme with illustrate th sign type, to include: s ns, proposed landscaping on, including location of fi	signage on the site nage on the buildings, facades, fell have signage and proposed freestanding signs and proposed attached signs, and e area ratio is established park, public building, or public/park, public building, or public/park examples of each sign type a around the base of the sign extures (or annotation regarding)	s, and street right- gnage ascia, parapet, d calculations private school
Pro	niect Name:	Permit#:	Reviewer:	

information included in my sub-	(print or type han mittal nacket is complete	ne), certify with my signature be , true, and correct, to the best of m	v knowledge
mornation included in my sub-	mittal packet is complete	, true, and correct, to the best of m	y Knowicage.
Signature of Applicant		Date	
Sign permits are valid for six mo	onths and may be renewe	ed for ½ permit fee. This form is for	new sign –



Temporary Use Permit Checklist

Map sheets and attached documents containing the following information shall be submitted with each application for a temporary use.

Applicant		Property Owner (if different)
Name		Name
Street Address		Street Address
City, State Zip		City, State Zip
Phone		Phone
Fax		Fax
E-mail		E-mail
Architect (if different)		Engineer/Land Surveyor (if different)
Name		Name
Street Address		Street Address
City, State Zip		City, State Zip
Phone		Phone
Fax		Fax
E-mail		E-mail
Project Name:	Lot#:	Reviewer:

Site Address				
Legal Description				
	(Subdivision)	(Lot)	(Block)	
Current Zoning				
Present Use of Prop	erty			
Proposed Use of the	Property			
Total Area of Site				
Project Name:	Lot#:		Reviewer:	

Narrative

1.	Category and narrative description of the proposed temporary use, including its start and end dates, anticipated attendance (for public interest or special events), hours of operation:				
2.	Description of proposed traffic controls; or, if the use is construction related, trucking route:				
3.	Description of surrounding street traffic capacity to absorb the proposed temporary use, if the use is anticipated to generate material amounts of traffic:				
4.	Description of restroom facilities and garbage collection facilities:				
5.	Description of any proposed mitigation strategies that will be employed to lessen the potential negative impact to surrounding land uses and public streets, including an estimate of the noise that will be generated by the use:				
6.	A description of the limitations on operations:				
7.	A description of food services:				
8.	A list of similar existing uses in the vicinity of the site:				
Pro	oject Name: Lot#: Reviewer:				

Мар	Sheet General Requireme	nts		
L	No larger than 24 in. x 36 in Largest engineering scale po Key map North arrow Fitle block with name of app	ossible	nan 11 in. x 17 in. sheet size ttal	
Infor	rmation Requirements			
	events, the location and type. The zoning of the subject proceeding of the subject procedured sight distance trial number, type, location, height proposed temporary use. Location, number, and deta (including hours of operation) Location and details of amplication and details of amplication of the temporary use is located areas allocated to stage the Location of all fire lanes exist. Location of all proposed temporary use is located to stage the Located tempora	use by the temporary use ses of merchandise to be roperty as well as surrous ngles ght, and area of all signs e ils of special lighting to b on and brightness of the l lification equipment to b urs of operation of the ec ojected routes to and fro ted in a parking lot, the lo temporary use sting on site inporary structures	and attention drawing devices to be used e used for the proposed temporary use ighting) e used at the proposed temporary used quipment) m the event) ocation and calculation of the percent of p	for
			ne), certify with my signature below the true, and correct, to the best of my know	
Signa	ature of Applicant		Date	
Proje	ect Name:	Lot#:	Reviewer:	




Tree Removal Permit Application Form

This form shall be submitted with each application for a tree removal permit.

Applicant		Property Owner (if different)
Name		Name
Street Address		Street Address
City, State Zip		City, State Zip
Phone		Phone
Fax		Fax
E-mail		E-mail
Architect (if different)		Land Surveyor (if different)
Name		Name
Street Address		Street Address
City, State Zip		City, State Zip
Phone		Phone
Fax		Fax
E-mail		E-mail
Project Name:	Lot #:	Reviewer:

Site Address		 	
Legal Description	(6 L li : :)	(0) 1)	
Current Zoning	(Subdivision)	(вюск)	
Present Use of Proper	rty		
Proposed Use of the F	Property		
Total Area of Site			
Number of Protected	Trees on Site		
Site Permit Approval: Date	□ YES □ NO		
Building Permit Appro	oval: □YES□NO		
Project Name:	Lot #:	 Reviewer:	

Narrative		
☐ Work description		
Map Sheet General Require	ments	
 24 in. x 36 in. sheet size Largest engineering scale Key map North arrow Title block with name of 		ubmittal
Required Information		
□ Limits of the constru□ Location of trees to and assigned a refer□ Caliper and common	te plan, showing: ngs, structures, and oth ction lines be removed, located be ence number name of all protected ement trees, shown wit	er improvements proposed y measurements from the two nearest property lines trees h caliper size and common name and scientific name
		name), certify with my signature below that the plete, true, and correct, to the best of my knowledge.
Signature of Applicant		Date
Project Name:	Lot #:	Reviewer:





Variance Application Form

This form shall be submitted with each application for a variance.

Applicant		Property Owner (if different)
Name		Name
Street Address		Street Address
City, State Zip		City, State Zip
Phone		Phone
Fax		Fax
E-mail		E-mail
Architect (if different)		Engineer/Land Surveyor (if different)
Name		Name
Street Address		Street Address
City, State Zip		City, State Zip
Phone		Phone
Fax		Fax
E-mail		E-mail
Project Name:	_ Lot#:	Reviewer:

Site Address				
Legal Description	(Subdivision)			
	(Subdivision)	(Lot)	(Block)	
Current Zoning				
Present Use of Prop	erty			
Proposed Use of the	Property			
Total Area of Site				
Project Name:	Lot#:		Reviewer:	

	the applicant seeks	this variance in order to:
	the zoning of the lot a	and adjacent lots is:
mitigating factors:	this variance will not o	disrupt adjacent lot owners due to the following
following routes:	items will be delivered	to the site in the following manner and along the
iance Application Cho		
One (1) completed a	pplication	rtv
One (1) copy of the r One (1) legible copy of proposed construction	of a site plan/plot plan (sc	strictions for the property (if applicable) aled/dimensioned drawing showing location of . x 17 in., or 8 ½ in. x 11 in.

information included in my submittal packet is complete, true, and correct, to the best of my knowledge. Signature of Applicant Date			l,information included in my s	(print or type i	name), certify with my signature bel	ow that the
Signature of Applicant Date	Signature of Applicant Date	ignature of Applicant Date	miormation included in my s	ubilittai packet is comp	ete, true, and correct, to the best of m	y Kilowieuge.
Signature of Applicant Date	Signature of Applicant Date	ignature of Applicant Date				
			Signature of Applicant		Date	



Zoning Clearance Permit Application Form

This form shall be submitted with each application to establish a new use or to request a change in use. Depending on the nature of the work, additional permits may be required.

Applicant		Property Owner (if different)
Name		Name
Street Address		Street Address
City, State Zip		City, State Zip
Phone		Phone
Fax		Fax
E-mail		E-mail
Architect (if different)		Engineer/Land Surveyor (if different)
Name		Name
Street Address		Street Address
City, State Zip		City, State Zip
Phone		Phone
Fax		Fax
E-mail		E-mail
Project Name:	Lot#:	Reviewer:

Site Address				
Legal Description	(Subdivision)			
	(Subdivision)	(Lot)	(Block)	
Current Zoning				
Present Use of Prop				
Proposed Use of the				
Total Area of Site				
Is this use classified	as a (check one):			
☐ Permitted Use				
☐ Conditional Use				
Project Name:	Lot#:		Reviewer:	
I O LOCK INVITIO	LUlπ.		110 410 44 61 .	

1.	Provide a detailed description etc.:	n of the proposed use	, including operations, display of good	ds, lighting,
2.	Describe the location and arand area (square feet) of all		ed to the proposed use, and the type,	location,
Re	quired Information			
	One (1) completed application	on		
		(print or type po	ama) cortifu with my signature hal	ow that the
			ame), certify with my signature bel te, true, and correct, to the best of m	
Sig	nature of Applicant		 Date	
J	• •			
	oject Name:	Lot#:	Reviewer:	